

https://discover.mcmaster.ca/map/

GIS SERVICES AND RESOURCES

McMaster University Library

CHRISTINE HOMUTH
SPATIAL INFORMATION SPECIALIST

SHERMAN CENTRE FOR DIGITAL SCHOLARSHIP

Overview

GIS

GIS Services

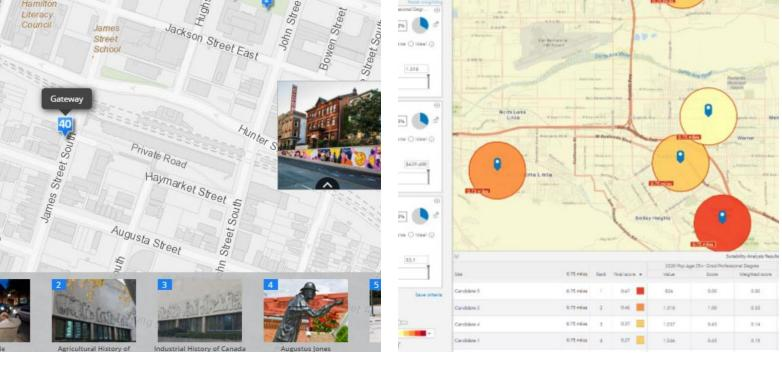
- Software
- Geospatial Data
- Support

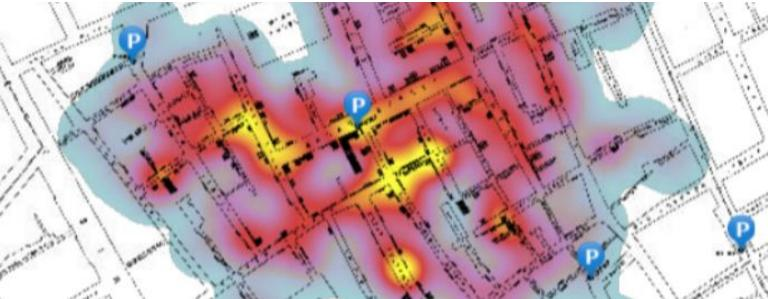
Contact & More Info

GIS

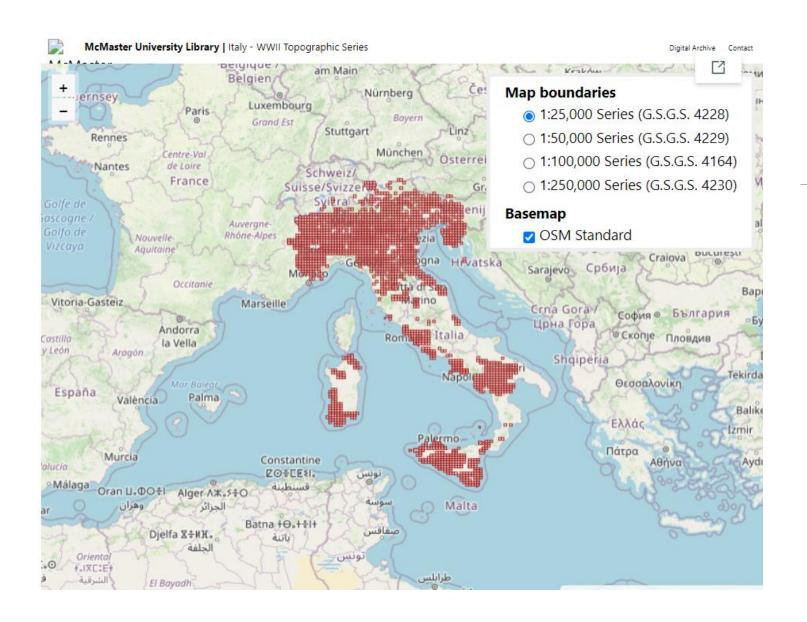
GIS

- Geographic Information Systems
- Digital or computer-based mapping
- Integrates hardware, software, and data for capturing, managing, analyzing and displaying all forms of **geographically referenced information** (data with a location)
- Allows us to view, understand, question, interpret, and visualize data in many ways that reveal relationships, patterns, and trends





GIS



Library Projects

Map Warper

Georeferencing historic maps and air photos

Web Map Indexes

https://library.mcmaster.ca/maps/ww2/italy-ww2topos/

Community-Engaged Research Partnerships Storymap

http://arcg.is/1PySD1

Collaboration with the Faculty of Social Sciences

SOFTWARE

Esri / ArcGIS

Desktop

ArcGIS Desktop (ArcGIS Pro)

Cloud

- ArcGIS Online
- App Builders
 - Instant Apps
 - Web App Builder
- Apps
 - Business Analyst Web App
 - City Engine
 - Community Analyst
 - GeoPlanner
 - Insights
 - StoryMaps

QGIS

- One of several free and open-source software
- Functional desktop application
- Compatible with Windows, Mac, Linux operating systems
- Responsive to the user community

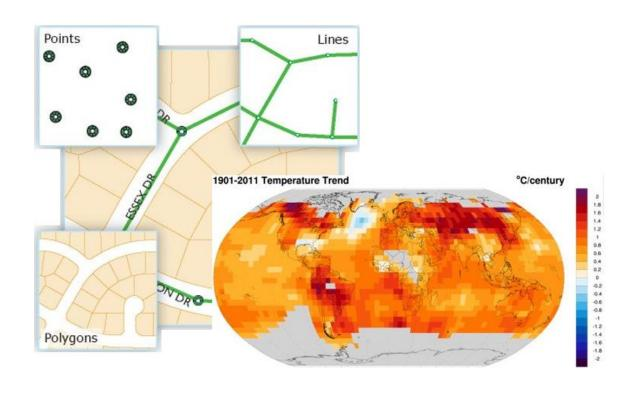
• See https://www.osgeo.org/projects/ for more open-source desktop and web mapping applications

Access to GIS Software

- Library workstations
 https://library.mcmaster.ca/services/computers-software
- Remote Computer Access
 https://library.mcmaster.ca/labstats/remoteconnect.html
- Esri Education Institution Agreement
 https://library.mcmaster.ca/services/gis

 ArcGIS Software Request Form

GEOSPATIAL DATA



Geospatial Data

- Vector and raster data models used to represent the real world
- Data collection GPS units, surveys, tablets, phones, crowdsourced
- Multiple datasets are stacked or layered
- Tabular data can also be "joined" to spatial data and displayed on a map

Geospatial Data

https://library.mcmaster.ca/collections/geospatial-data

Scholars GeoPortal

McMaster University Library

Open Data Portals

Contact Us!



Scholars GeoPortal

geo.scholarsportal.info

- Ontario Council of University Libraries (OCUL) service
- Access to open and restricted* geospatial data for Ontario and Canada
- Search, view, download, share, and export (PDF, JPG, e.g.) capabilities
- Login for off-campus access
- * Restricted = McMaster community for teaching and research purposes

McMaster University Library

https://library.mcmaster.ca/maps/geospatial/

- Local geospatial data
- Restricted data that can't be made available online
- Example datasets
 - City of Hamilton parcel/land use data, tree inventory, licensed data not available through open data portal
 - Teranet Ontario parcel boundaries
 - Large imagery datasets
- Data Request Form

Greater Toronto and Hamilton Area (GTHA) Boundary	Ontario Ministry of Natural Resources	2012	Ering.
Hamilton Digital Orthophotos	City of Hamilton, Information Technology Services, GIS Services.	Select years between 1999 and 2014	20
Hamilton Parcel/Land Use Data	Teranet Inc. and The City of Hamilton, Dept. of Planning and Economic Development.	Select years between 2009 and 2018	
Hamilton Street Railway (HSR) Bus Routes	City of Hamilton	2007 -	
Hamilton Tree Inventory	City of Hamilton, Ontario	2009 / 2016	
Hamilton Vector Data Set	City of Hamilton, Information Technology Services, GIS Services.	2003 - 2018	
Ontario Parcel Boundaries	Teranet Inc.	2009 - 2016	

Open Data Portals

Open Hamilton (City of Hamilton)
https://open.hamilton.ca/

Ontario GeoHub (Province of Ontario)
https://geohub.lio.gov.on.ca/

Open Data and Open Maps (Government of Canada)

https://open.canada.ca/en



Explore Open Data by Category











Business & Economy

City Services Census & Demographics

Culture & Tourism





Health & Safety







Parking & Transportation

Parks & Recreation

SUPPORT AND RESOURCES

Support and Resources







CONSULTATIONS

INSTRUCTION / WORKSHOPS

ONLINE MODULES AND RESOURCES

Consultations

- Individual or group
- Finding and analyzing geospatial data
- Assistance with GIS software
 - ArcGIS software and licenses
 - Getting started with GIS
 - Analysis
 - Troubleshooting
 - O ...



u.mcmaster.ca/scds-events

Instruction and Workshops

- In-class instruction sessions
- Workshops geared to specific programs or areas of research
- Sherman Centre for Digital Scholarship (SCDS) workshop series:
 - Do More with Digital Scholarship
 - Data Analysis Support Hub (DASH)

Online Modules and Resources

SCDS Online Learning

- https://scds.ca/onlinelearning/
 - Introduction to GIS (QGIS)
 - Introduction to GIS (ArcGIS Online)
 - Introduction to the ArcGIS Business Analyst Web App (BAO)
 - Introduction to ArcGIS StoryMaps

QGIS Resources

- LinkedIn Learning
- Tutorials
- · <u>Documentation</u>

Esri

- Learn ArcGIS
- Webinars, conferences, and events
- · Online documentation



Questions?

libgis@mcmaster.ca

https://library.mcmaster.ca/services/gis